

Deltares

Independent institute for applied research in the field of water, subsurface and infrastructure

Living in deltas, coastal areas and river basins





Living in deltas, coastal areas and river basins








Leading top institute

- Deltares is independent and has stringent quality standards for its consultancy
- Knowledge is the key

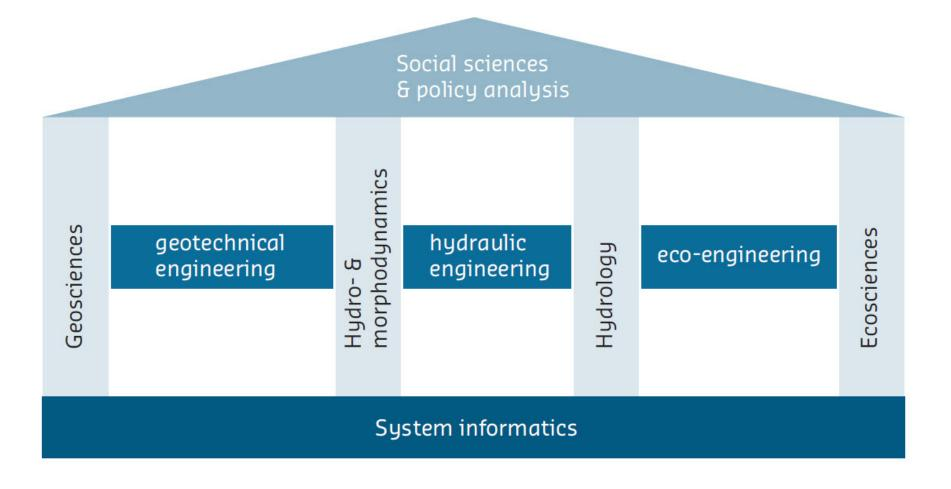


Facts and figures



- Legal form: Foundation under Dutch law
- Workforce: 840
- Number of nationalities: 28
- Annual turnover: 113 million euros
- Locations: Delft and Utrecht
- National and international activities
- Unique in-house facilities

Excellent expertise



Sharing knowledge

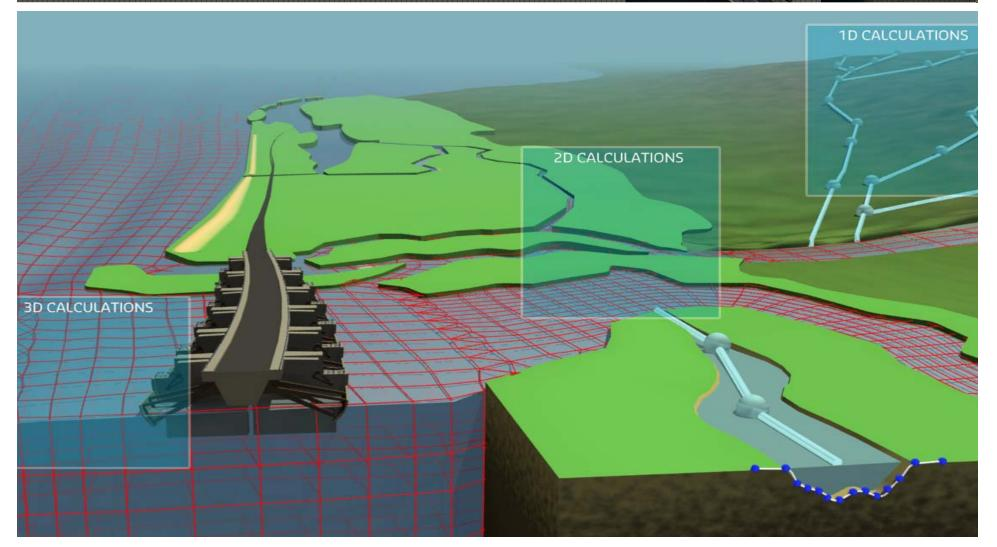


Through serious gaming, (open source) software, publications, data and models, doctorate supervision, Deltares Academy, workshops, congresses and projects/research projects



Open software

System informatics



- Deltares software used in more than 100 countries
- Open software establishes sharing community



Hydro- & morphodynamics



- Ter Heijde peninsula: 128 hectares (256 soccer fields)
- Protection against rising sea levels and space for nature



Extension of Rotterdam harbour

Hydro- and morphodynamics/ Environmental sciences & eco-engineering / Hydraulics and geotechnical engineering



- Research and advice on port design
- Testing coastal defences using scale models
- Tidal flow predictions for ships during the construction phase
- Environmental impact assessments and cooling water discharges



Climate Proof Areas

Social sciences & policy analyses





- Bruinisse the dike as part of the village
- The dike is a part of the village and it is the link with the water



Singapore Marina Bay

Hydrological sciences / Environmental sciences & eco-engineering



- Marina Bay: from estuary to freshwater reservoir
- Objective: an operational water quality management system
- Collaboration with the Singapore Public Utilities Board



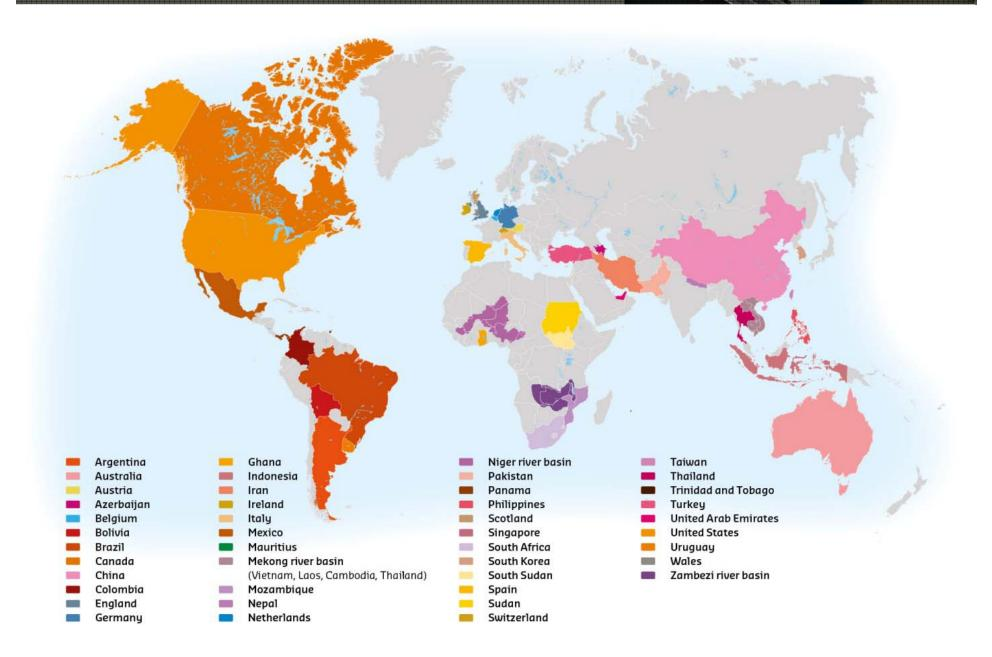
Flood forecasting for USA

Hydrological sciences / System informatics



Support for National Weather Service and Forecasting Centres during implementation of their own system based on Delft-FEWS

Delft-FEWS in more than 40 countries



Mekong Delta Plan Vietnam

Hydrological sciences / Environmental sciences & eco-engineering



- Flood precautions, river basin management, water quality and salt intrusion
- Global Water Programme
- Dutch government partnered with Dutch Engineering Firms

Thailand floods

Hydrological sciences / Social sciences & policy analyses



Advising the Thai Prime Minister and crisis team on flood control measures



Large-scale practical testing

System informatics / Applied geosciences & soil mechanics



- Learning more about failure mechanisms
- Field validation of new measurement techniques
- New knowledge saves millions of euros

IJkdijk Booneschans: many successful failures

2007 wave overtopping



2012 core instability + piping (2x)









2008 overall stability





IJkdijk – goals and results

Goals:

- testing sensors and processing ICT under field conditions
- learn from geotechnical failure mechanisms of dikes

Results:

- macrostability: smaller uncertainty in predictions
- backward erosion piping: improved safety model and three prototypes of safety measures
- microstability (slumping of a badly constructed dike body): confirmation that the process is really slow



Preventing pipe development

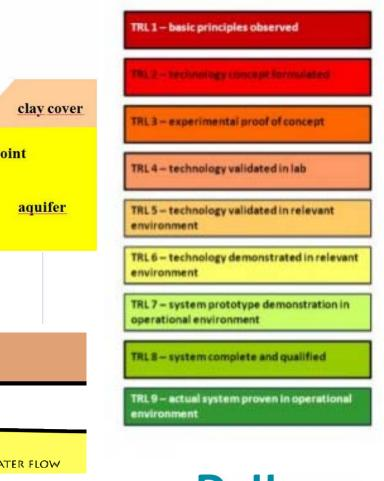
Vertically inserted sand-blocking geotextile

high water pipe clay cover entry point groundwater flow seepage length geotextile shield

Coarse sand barrier (single filter)

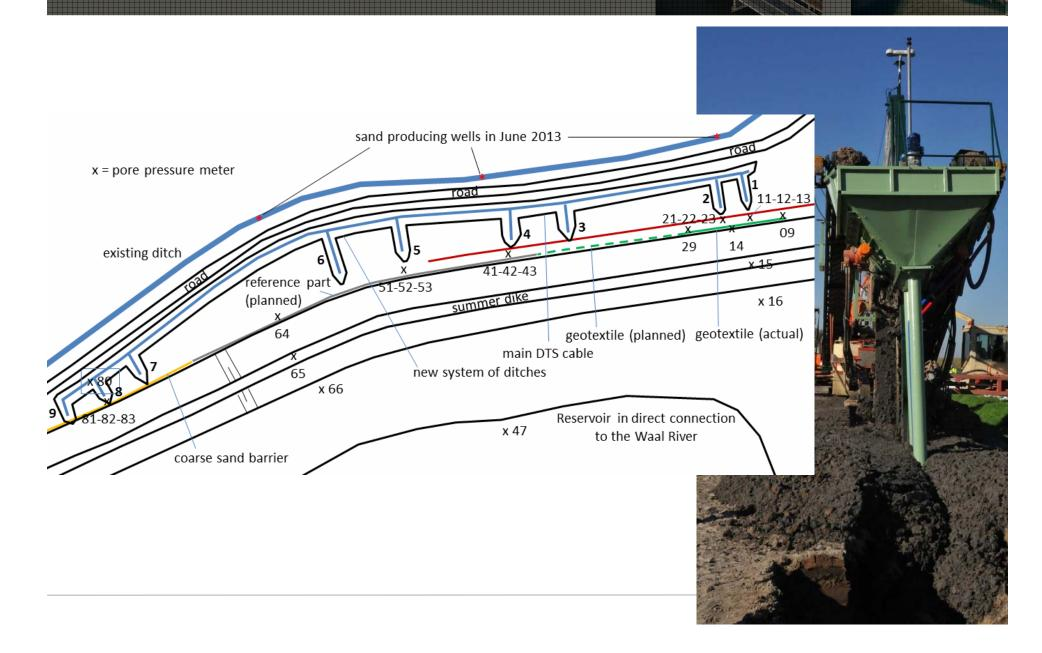
DIKE PIPE SAND GRAINS GROUNDWATER FLOW

TECHNOLOGY READINESS LEVEL

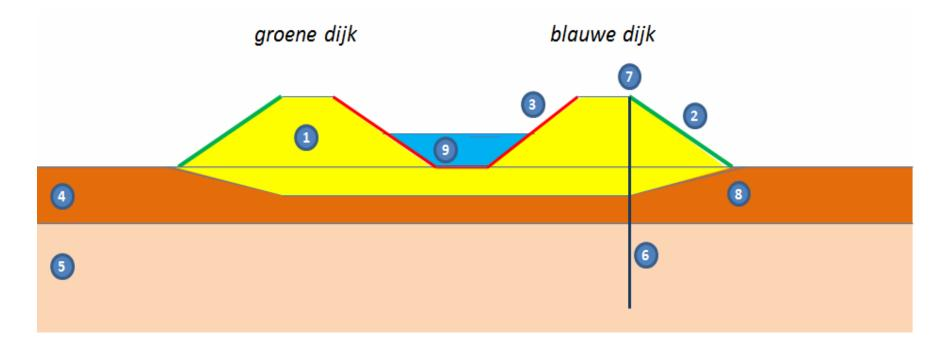




LiveDikes – e.g. Willemspolder field lab



2nd half of 2017 at Eemdijk (NL), as part of a national research program
Dike with sheet pile wall, dike without, and push-over tests of single/double/triple profiles



US Department of Homeland Security

Cooperation with Rensselaer Polytechnic Institute (NY, USA) & US Army Corps of Engineers

Project: Development & Full-Scale Testing of Early Detection Tools for Flood-Control Infrastructure



National Science Fund – PIRE-program 2012-17

US\$3.9 million for research in sustainability of earth dams and levees

Colorado School of Mines, MS state university, University of MS, IRSTEA, Bangladesh University of Technology, Deltares



FloodProBe – 2009-2013

FP7-project, to provide cost-effective means for flood risk reduction in urban areas

Pilot sites: Humber Estuary, Rotterdam airport, Isle of Dordrecht, Trondheim, Orleans, Prague, case study Gloucestershire

Consortium of 14 partners from 7 countries, led by Deltares



UrbanFlood – 2010-2012

UrbanFlood was a FP7-project investigating the use of sensors within flood embankments to support an online early warning system, real time emergency management and routine asset management.

TNO (NL), STOWA (NL), HR Wallingford (UK), Cyfronet AGH (PL), OOO Siemens (Russia), University of Amsterdam (NL), Deltares (NL)

Test sites near Amsterdam, Boston (UK) and Emmerich (D)


Final evaluation: "Excellent"



CIrcle (Critical Infrastructure)

Touch table application to analyse cascade-effects using Open Data Applied so far for floods, but easily adapted to e.g. earthquakes or droughts







Answer to call FP7-SEC-2013-2.1-2, targeting the Impact of Extreme Weather on Critical Infrastructures

Extreme weather ranging from storms, intense rainfall to cold waves and droughts

Consortium led by TNO (NL), 11 other partners, from I, E, IRL, UK, D, N, FIN, NL, including Deltares



MPM Dredge (2013-2017 – Marie-Curie)

Aim of MPM Dredge: to develop, validate and demonstrate a joint three-dimensional computer code for modelling large deformation problems for soil-fluid interaction, including generation and dissipation of (excess) pore pressures, with special dedication to dredging applications.

MPM Community: UPC Barcelona (E), UC Berkeley (USA), University of Cambridge (UK), Delft University of Technology (NL), Deltares (NL), TU Hamburg-Harburg (D), University of Padua (I), University of Salerno (I)

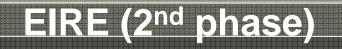


CI2Lab (2nd phase RIA to INFRAIA-02-2017)

CI2Lab coordinates the Research Infrastructure that enhances the engineering of the Critical Infrastructure of Europe

Coordinated by Deltares (NL), other participants from CH, SLO, N, E, F, UK, NL







Consortium led by Trinity College Dublin (IRL), with 18 other partners from NL, D, IRL, PL, A, E, I, UK, P, CRO, N

The EIRE project will increase the resilience of land-based and waterborne transport in Europe to the disruptive effects of extreme weather, natural and man-made hazards; it will decrease the risk of disruption due to these effects, improve operation during such events, and more quickly and safely restore the system to full operational capacity following an event. Furthermore, it will increase performance during normal operation.



WaterPiPP - 2014-2016

To mobilise the procurement power of public and private actors in order to speed up innovation and contribute to solve water related societal challenges and to improve the competitiveness of the European Water Industry in a global market

Partners: OLEau (F), Arca Lomdardia (I), Universidad Zaragoza (E), VTT (FIN) ICLEI Europe (D), ARTI Puglia (I), TEHA Abrosetti (I), WssTP (B), Aqua Publica Europea (B), KTN (UK), City of Rotterdam (NL), Deltares (NL)



New calls

LC-CLA-04-2018: Resilience and sustainable reconstruction of historic areas to cope with climate change and hazard events (RIA)


SC5-17-2018: Towards operational forecasting of earthquakes and early warning capacity for more resilient cities (RIA)

open 14 Nov 17, stage 1 deadline 27 Feb 18, stage 2 5 Sep 18

SU-INFRA01-2018-2019-2020: Prevention, detection, response and mitigation of combined physical and cyber threats to critical infrastructure in Europe

In 2018 and 2019, they should focus on any type of installation belonging to one of the following critical infrastructures: water systems, energy infrastructure (power plants and distribution), transport infrastructure, communication infrastructures, health services, e-commerce and the postal infrastructure, and financial services. Priorities for 2020 will be defined at a later stage.





Thoughts about PRIMA (including non-Mediterranean countries like Germany, Luxembourg and Jordan)

Knowledge and experience with drought issues available within Deltares (unit of Inland Water Systems, geology-unit)

